## Thornton Corridor Study Update Short Term Action Plan - July 2017

## 1.0 Background & Introduction

- 1.1 The opening of Broom's Cross Road in August 2015, brought changes to traffic and travel patterns in the Thornton area. Since the road opened people have been getting in contact and telling us about the issues you are experiencing. Some of the issues we are hearing about are long standing issues and some appear to be due to recent changes in travel patterns. We have listened to you and have looked into each of the issues in more detail as part of the Thornton Corridor Study.
- 1.2 The Thornton Corridor Study has investigated each of the issues you told us about and we have looked at measures which could improve conditions. For the study the area was split into the following:
  - Moor Lane Area including Chesterfield Road junction
  - Quarry Road / Park View Area including Edge Lane, Edgemoor Drive,
     Virgins Lane, Ince Road and Southport Road
  - Park View and Broom's Cross Road roundabout
  - Moor Lane Roundabout
  - Buckley Hill Lane / Edge Lane
- 1.4 Each of the issues you told us about has been looked at using information we already had and new information has been collected. Each of the options which could be put in place to make things better has been looked at by a team of experts and given a RED, AMBER or GREEN status.
  - GREEN options have a positive effect and can be implemented straight away.
  - AMBER options should have a positive effect but require additional work, consultation and funding to be allocated.
  - RED options are either not deliverable due to significant practical difficulties or would not have a positive effect.

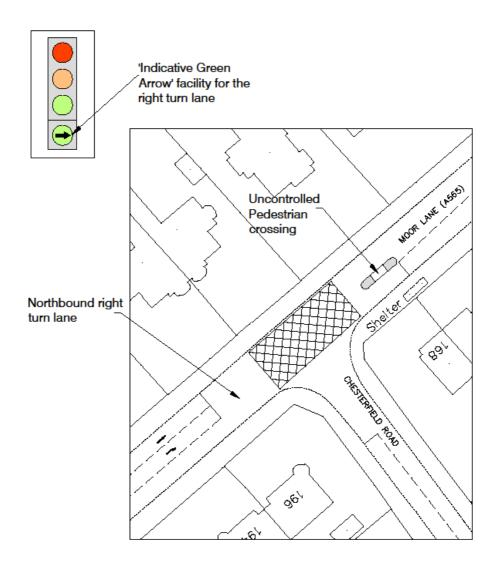
### 2.0 Short Term Action Plan

2.1 We have created this short term action plan for the Thornton Corridor by looking at the options which are GREEN or AMBER that we believe will improve conditions for the people living in Thornton.





## 2.1 Moor Lane Area - Chesterfield Junction



## **2.1.1 Issue raised by the public: Queuing traffic on Moor Lane and Chesterfield Road** – The study has identified that the Moor Lane / Chesterfield Road junction is one of

the primary causes of traffic queues along Moor Lane, which can then cause other traffic related issues, such as rat-running. The study identified a number of actions with a view to improving traffic flows along Moor Lane as follows:



Action	Pros & Cons	Timeframe	Red / Amber / Green
Investigate removing the uncontrolled pedestrian crossing facility.	More green time for northbound and southbound Moor Lane Traffic by increasing the overall signal cycle time for traffic.	Pedestrian survey at the junction Analysis of data Reporting of results - July	Amber
Trial removal of the bus priority measures.	It is anticipated this would only provide a limited increase in capacity due to the number of times this is activated.	Undertake trial – summer 2017	Green
Trial removal of the north bound right-turn indicative arrow.	More green time for Southbound Moor Lane traffic	Undertake trial – summer 2017	Green

- 2.2 Quarry Road / Park View Area Including Edge Lane, Edgemoor Drive, Virgins Lane, Ince Road and Southport Road
- **2.2.1 Issue raised by the public: Rat Running to and from Ince Road** The study concluded that since the opening of Broom's Cross Road traffic volumes on Ince Road have increased and the speed of traffic has marginally increased, despite the reduction in the speed limit to 20mph. This increase in traffic has probably been caused by the traffic rat running to / from Ince Road to avoid queuing traffic on the Quarry Road / Park View junction and the Quarry Road / Moor Lane junction. This rat running issue is long standing and there is evidence to show this was an issue before the opening of Broom's Cross Road. The following actions seek to address the study findings;



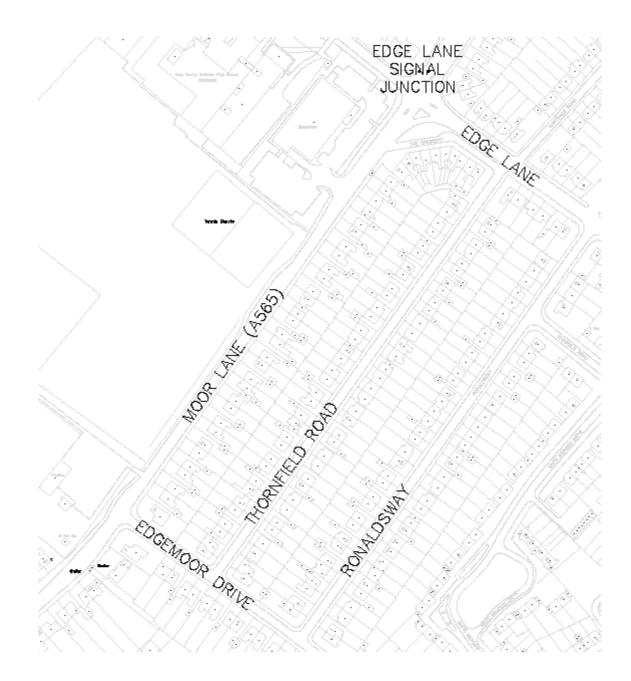




**2.2.2 Issue raised by the public: Rat Running along the residential section of Southport Road** – Since the opening of Broom's Cross Road rat-running traffic, avoiding the roundabout on Brooms Cross Road - predominately in the PM Peak - has been reported on the residential section of Southport Road.

Action	Pros & Cons	Timeframe	Red / Amber / Green
Consult on the installation of traffic calming along Ince Road.	Speed cushions would reduce speeds and make the route less attractive as a rat run.	Design scheme – July / August Consult on scheme – September / October	Amber
Trial of altering the signals to give Quarry Road / Park View more green time at the expense of Virgins Lane and/or Ince Road.	This would reduce the frequency that the green signal is activated for Virgins Lane and or Ince Road which would allow the green signal on the A565 to stay on longer.	Undertake trial – July / August	Green
Consult on the closure of the residential section of Southport Road from Park View and improve existing turning head.	This would help to remove rat running along the existing residential section of Southport Road in the pm peak.	Design scheme – July / August Consult on scheme – September / October	Amber

**2.2.3 Issue raised by the public: Rat- running to and from Edgemoor Drive** -The available survey data shows that Edgemoor Drive is a primary source for the difference in traffic recorded between the Edge Lane and Chesterfield Road signal junctions. In addition, recorded data show Thornfield Road and Ronaldsway significantly contribute to the flows recorded on Edgemoor Drive. This would support the reports that rat-running is occurring on these roads.





Action	Pros & Cons	Timeframe	Red / Amber / Green
Consultation on the installation of a one way system on Edgemoor Drive / Thornfield Road and Ronaldsway.	This could reduce rat running in either the am or pm peak depending on the direction of the one-way traffic. There would however be disruption to local traffic, and it could have a detrimental effect on adjoining roads by increasing traffic volumes.	Design scheme – May Consult on scheme – July/August	Amber
Consultation on the introduction of traffic calming on Thornfield Road and Ronaldsway.	Physical measures, such as speed cushions, can reduce traffic speeds for all traffic which may deter some rat running traffic.	Design scheme – May Consult on scheme – July / August	Amber
Consultation on the closure of Edgemoor Drive – preventing access to / from Moor Lane.	This option is more effective in removing the rat running traffic; however there are wider issues that need to be considered such as turning space for vehicles and servicing of the properties by deliveries and refuse collections. This option will cause significant disruption to local traffic and possible additional rat-running.	Design scheme – May Consult on scheme – July / August	Amber



## **2.2.4 Issue raised by the public: Large number of High School pupils crossing Moor Lane** – The study found there are conflicts between the large number of pupils crossing the road at peak times and the traffic travelling along the road. As stated in the table below a number of modifications have already been made and we are monitoring the effectiveness of the measures implemented in January 2017.

Action	Pros & Cons	Timeframe	Red / Amber / Green
Keep the crossing under review to assess the effectiveness of changes to the crossing made in Jan 17 which included modifications to the signal timings and installation of additional guardrail.	To keep crossing under review to assess ongoing suitability of the junction.	Ongoing.	Green

## 2.2.4 Issue raised by the public: Stationary vehicles in the yellow box junction -

The study identified that stationary vehicles in the yellow box junctions at Virgins Lane and Edge Lane, on occasions, blocks traffic at the junction. This blocking of traffic creates safety issues for traffic on all arms of the junctions. The actions below are proposed to improve the compliance with the yellow box markings.

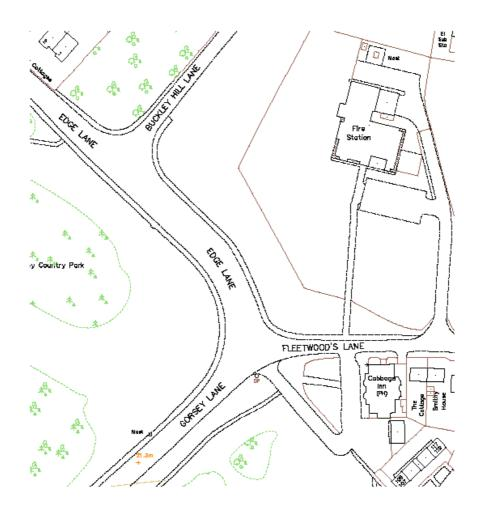
Action	Pros & Cons	Timeframe	Red /
			Amber /
			Green
Review of existing	This will improve	Undertake design and	Amber
box markings at the	driver behaviour and	apply for Traffic	
junction and	compliance with the	Regulation Order – July /	
modify where	box markings which	August	
necessary.	will improve traffic		
	flow.		
Undertake	This will improve	Consultation with the	Amber
enforcement of	driver behaviour and	Police regarding plan for	
yellow box marking	adherence to the box	enforcement activity -	
initially in	makings which will	July /August	
partnership with	improve traffic flow.	Assess the need for	
the police and		camera enforcement –	
longer term with		September / October	
ANPR cameras.			

## 2.3 Broom's Cross Roundabout

# 2.3.1 Issue raised by the public: Traffic queuing on Park View during peak hours – The study has found that as the volume of PM peak traffic from Broom's Cross Road (travelling north bound towards Southport) increases, the gap available for Park View traffic to discharge onto the roundabout decreases. This causes slow moving / queuing traffic on both Park View and Quarry Road in the PM peak northbound. The following actions seek to address the study findings.

Action	Pros & Cons	Timeframe	Red /
			Amber / Green
Trial to keep the Northbound Brooms Cross Road traffic on the inside circularity lane of the roundabout.	This may assist in maintaining a left turn flow out of Park View by separating the potential merger of traffic until further down Southport Road. It should also improve circulatory traffic flows on Brooms Cross Road Roundabout.	Trial – July / August	Green

## 2.4 Buckley Hill Lane / Edge Lane



## 2.4.1 Issue raised by the public: Traffic flows on Edge Lane, including HGVs.

Driver behaviour means that some motorists are using the traditional Edge Lane and Lydiate Lane route to Formby from the Bootle direction. Buckley Hill is viewed as an under used alternative to gain access onto Broom's Cross Road. By encouraging motorists to use the Buckley Hill Lane linkage this could reduce the traffic volumes on Edge Lane, Lydiate Lane and ultimately on Quarry Road, Park View and possibly Moor Lane.



Action	Pros & Cons	Timeframe	Red /
			Amber /
			Green
To promote	The junction	The route is included	Amber
Buckley Hill and	realignments and	on the LCR Key Route	
Brooms Cross Road	signing improvements	Network.	
as the primary	would improve the	Funding application to	
route to Liverpool	journey time along the	the City Region has	
by a combination	Buckley Hill linkage and	already been	
of signing and	promote this as the	submitted. Outcome	
junction alignment	preferred route to	of application will be	
works.	Liverpool and Bootle.	known by the end of	
	This would have the	2017.	
	effect of reducing traffic		
	volumes on Edge Lane		
	and Lydiate Lane, thus		
	reducing the amount of		
	traffic using Moor Lane.		

## 3.0 What we will be doing

**3.1** We have a lot of work to do on this short term action plan and we have set this out below.

## 3.2 July 2017

- **Moor Lane / Chesterfield Road Junction:** Survey the junction This has now been completed.
- Moor Lane / Chesterfield Road Junction: Review bus measures Trial removal from signal operation
- **Moor Lane / Chesterfield Road Junction**: Trial removal of the north bound right-turn indicative arrow on the traffic light.
- Edgemoor Drive / Thornfield Road and Ronaldsway: Undertake public consultation with the residents of the roads Ongoing
- **Broom's Cross Roundabout:** Undertake trial to improve circularity traffic flows

## 3.3 August 2017

- **Quarry Road / Park View / Virgins Lane / Ince Road:** Trial of alteration of traffic signals to provide Quarry Road and Park View with more green time
- **Ince Road**: Design traffic calming scheme
- **Southport Road**: Work up an outline design for the closure of Southport Road from Park View and improvements to the turning head
- **Virgins Lane, Edge Lane, Green Lane**: Legal work required to modify the yellow box markings
- Virgins Lane, Edge Lane, Green Lane: Start consultation with the Police regarding enforcement



## 3.4 September / October 2017

- Edgemoor Drive / Thornfield Road and Ronaldsway: Review results of the Edgemoor Drive, Thornfield Road, Ronaldsway public consultation
- **Ince Road**: Consultation on traffic calming scheme
- Quarry Road / Park View / Virgins Lane / Ince Road: Consultation on traffic prohibition scheme
- **Southport Road**: Start public consultation period for the closure of Southport Road from Park View and improvements to the turning head
- Virgins Lane, Edge Lane, Green Lane: Review of need for camera enforcement
- Edgemoor Drive / Thornfield Road and Ronaldsway: Develop proposals following public consultation review for discussion with Cabinet and Ward Members

## 5.0 Next steps

5.1 As work on the action plan is completed we will keep our website up to date <a href="https://www.sefton.gov.uk/thorntoncorridor">www.sefton.gov.uk/thorntoncorridor</a> We will also be developing a longer term action plan which will include options which would take longer to introduce.

