# Sefton Metropolitan Borough Council

### **Public Spaces Protection Order**

### **Dog Control**

#### Anti-social Behaviour, Crime and Policing Act 2014, Part 4

Sefton Metropolitan Borough Council in exercise of the powers conferred on it by Section 59 of the Anti-Social Behaviour, Crime and Policing Act 2014 makes the following Order —

#### 1. Citation

This Order may be cited as the **Sefton MBC Public Spaces Protection Order [Dog Control]** and for the purposes of any enforcement proceedings, Notices, documents or correspondence the short title **Dog Control Order** may be given.

#### 2. Interpretation

- In this Order the expressions "the Authority" or "the Council" shall mean Sefton MBC whose principal offices are Magdalen House, 30 Trinity Road, Bootle, L20 3NJ.
- (2) In this Order any reference to a numbered section is a reference to the section so numbered in the Anti-Social Behaviour, Crime and Policing Act 2014 ("the Act").
- (3) For the purposes of this Order a person who habitually has a dog in his/her possession shall be taken to be in charge of the dog at any time unless at that time some other person is in charge of the dog.
- (4) Any reference in the Schedules to this Order to "prescribed charity" shall mean any of the following charities —
  - (a) **Dogs for the Disabled** (registered charity number 1092960);
  - (b) Support Dogs (registered charity number 1088281);
  - (c) Canine Partners for Independence (registered charity number 803680);
  - (d) **Dog A.I.D**. (registered charity number 1098619);
  - (e) **Dogs for Good** (registered charity number 1092960);
  - (f) Guide Dogs (registered charity number 209617); and
  - (g) Hearing Dogs for Deaf People (registered charity number 293358).

## 3. Effect

# (1) This Order shall come into force on 14<sup>th</sup> July 2017

(2) This Order is made as the Council is satisfied on reasonable grounds that the two conditions prescribed by section 59(2) and (3) of the Act have been met, namely:

#### (a) The first condition:

- Activities carried on in a public place within the Authority's area have had a detrimental effect on the quality of life of those in the locality ("the Activities"); or
- [ii] It is likely that activities will be carried on in a public place within the Authority's area ('the Activities") and that they will have a detrimental effect on the quality of life of those in the locality;

and such Activities are set out in the respective Schedules to this Order

#### (b) The second condition:

The effect, or likely effect, of the Activities -

- (i) is, or is likely to be, of a persistent or continuing nature,
- (ii) is, or is likely to be, such as to make the activities unreasonable, and
- (iii) justifies the restrictions imposed by this Order.
- (3) This Order relates to each public place referred to in Schedules 1, 2, 3 4 and 5 to this Order ("the Restricted Areas") together with such other Schedules as may be included under any variation of the Order from time to time and —
  - (a) prohibits specified things from being done in the Restricted Area ("the Restrictions") as may be set out in the Schedules,
  - (b) requires specified things to be done by persons carrying on the Activities in the Restricted Area ("the Requirements"), or
  - (c) does both of those things.

#### 4. Requirement to provide name and address

(1) For the purposes of enforcing the provisions of this Order any person who appears to a duly authorised officer of the Authority or to a Police Officer to be in charge of any dog to which the provisions of this Order apply shall confirm their full name, address and date of birth upon any request having been made in that respect whether verbally or in writing by any such officer and within such time as may be stipulated by that officer.

# 5. Offence of failing to comply with this Order

- (1) It is an offence for a person without reasonable excuse—
  - (a) to do anything that a person is prohibited from doing by a public spaces protection order, or
  - (b) to fail to comply with a requirement to which a person is subject under a public spaces protection order.
- (2) A person guilty of an offence under this section is liable on summary conviction to a fine not exceeding level 3 on the standard scale.
- (3) A constable or an authorised person may issue a fixed penalty notice to anyone he or she has reason to believe has committed an offence under section 67 of the Act in relation to the Order,
- (4) A fixed penalty notice is a notice offering the person to whom it is issued the opportunity of discharging any liability to conviction for the offence by payment of a fixed penalty to the Council.

# 6. Duration of Order

- (1) This Order will remain in force for the period of **3 years** from the date that it comes into force specified in paragraph 3(1).
- (2) Before the time when this Order is due to expire, the Council may extend the period for which it has effect if satisfied on reasonable grounds that doing so is necessary to prevent —
  - (a) an occurrence or recurrence after that time of the Activities, or
  - (b) an increase in the frequency or seriousness of the Activities after that time.
- (3) The Order may be so extended more than once.

## 6. Variation and discharge of the Order

- (1) The Council may vary this Order
  - (a) by increasing or reducing the Restricted Areas;

- (b) by altering or removing a prohibition or requirement included in the Order, or adding a new one.
- (2) Where the Council considers it appropriate to do so the Order may be discharged by the Council before the end of the period that the Order may remain in force specified in paragraph 5(1).

## 7. Challenging the validity of the Order

- (1) Under the provisions of section 66 of the Act an interested person may within 6 weeks of the making of this Order apply to the High Court to question its validity or the validity of any variation of this Order on the grounds specified in section 66(2) of the Act, namely –
  - (a) that the Council did not have power to make the Order or variation, or to include particular prohibitions or requirements imposed by the Order (or by the Order as varied);
  - (b) that a requirement under Chapter 2 of Part 4 of the Act was not compiled with in relation to the Order of variation.

Dated this 14 Th day of JUCY, 2017

## The Common Seal of the Sefton Metropolitan Borough Council

was hereunto affixed in the presence of -



100,076

**Duly Authorised Officer** 

# The fouling of land by dogs

## 1. The Restricted Areas

(1) Any land within the Metropolitan Borough of Sefton which is open to the air and to which the public are entitled or permitted to have access to (with or without payment) including any land which is covered but which is open to the air on at least one side.

# 2. The Requirements

- (1) If a dog defecates at any time on land to which this Schedule applies a person who is in charge of that dog shall remove the faeces from the land forthwith **unless**
  - (a) that person has a reasonable excuse for failing to do so; or
  - (b) the owner, occupier or other person or authority having control of the land has consented (generally or specifically) to his/her failing to do so.

# 3 Exemptions

- (a) is registered as a blind person in a register compiled under section 29 of the National Assistance Act 1949; or
- (b) has a disability which affects his/her mobility, manual dexterity, physical coordination, or ability to lift, carry or otherwise move everyday objects, in respect of a dog trained by a prescribed charity and upon which that person relies for assistance.

For the purposes of this Schedule —

- (a) placing faeces in a receptacle on the land which is provided for that purpose, or for the disposal of waste, shall be sufficient removal from the land;
- (b) being unaware of the defecation (whether by reason of not being in the vicinity or otherwise), or not having a device for or other suitable means of removing the faeces shall not be a reasonable excuse for failing to remove the faeces;

#### The exclusion of dogs from land

#### 1. The Restricted Areas

- (1) All enclosed children's playgrounds and all fenced sports pitches including multi use game sports facilities including bowling greens within the Metropolitan Borough of Sefton which is open to the air and to which the public are entitled or permitted to have access to (with or without payment) including any land which is covered but which is open to the air on at least one side.
- (2) All marked sports pitches within the Metropolitan Borough of Sefton within defined dates which is open to the air and to which the public are entitled or permitted to have access to (with or without payment) including any land which is covered but which is open to the air on at least one side.

#### 2. The Restrictions

- (1) A person in charge of a dog shall not take the dog, nor shall allow the dog to enter and to remain, on any land described in paragraph 1(1) of this Schedule at any time;
- (2) A person in charge of a dog shall not take the dog, nor shall allow the dog to enter and to remain, on any land described in paragraphs 1(2) of this Schedule at any time from

Football or Rugby pitches from 01 September to 31st May inclusive

Cricket pitches from 01 April to 30th September inclusive

**unless** in the case of either of the restrictions described under paragraphs 2(1) and (2)[2]respectively of this Schedule —

- (a) that person has a reasonable excuse for doing so; or
- (b) the owner, occupier or other person or authority having control of the land has consented (generally or specifically) to his/her doing so.

#### 3. Exemptions

The offence does not apply to a person who

- (a) is registered as a blind person in a register compiled under section of the National Assistance Act 1949; or
- (b) is deaf, in respect of a dog trained by Hearing Dogs for Deaf People (registered charity number 293358) and upon which that person relies for assistance; or
- (c) has a disability which affects his/her mobility, manual dexterity, physical coordination, or ability to lift, carry or otherwise move everyday objects, in respect of a dog trained by a prescribed charity and upon which that person relies for assistance.

## Dogs on leads

## 1. The Restricted Areas

- (1) Any land within the Metropolitan Borough of Sefton which is used as a memorial, burial ground, cemetery or garden of remembrance together with any forecourt, terrace, yard or walkway providing access, and together with adjoining verges, landscaped areas and gardens.
- (2) Any land within the Metropolitan Borough of Sefton which is a designated carriageway (A or B classified roads) together with the adjoining footpaths and verges of such carriageways.
- (3) Any Land with the Metropolitan Borough of Sefton which is a designated Picnic Area or family area

### 2. The Requirements

- A person in charge of a dog shall at all times keep the dog on a lead of not more than 2.0 metres in length unless:
  - (a) that person has a reasonable excuse for failing to do so; or
  - (b) the owner, occupier or other person or authority having control of the land has consented (generally or specifically) to his/her failing to do so.

## 3. Exemptions

The offence does not apply to a person who -

- (a) is registered as a blind person in a register compiled under section 29 of the National Assistance Act 1949; or
- (b) is deaf, in respect of a dog trained by Hearing Dogs for Deaf People (registered charity number 293358) and upon which that person relies for assistance; or
- (c) has a disability which affects his/her mobility, manual dexterity, physical coordination, or ability to lift, carry or otherwise move everyday objects, in respect of a dog trained by a prescribed charity and upon which that person relies for assistance.

# 4. Definition of a lead

For the purposes of this Schedule the definition of a lead is

Any rope, cord, leash, or similar items used to tether control or restrain a dog but does not include any such item which is not actively used as a means of restraint so that the dog remains under a persons close control.

## Dogs on leads by direction

### 1. The Restricted Areas

(1) Any land within the Metropolitan Borough of Sefton which is open to the air and to which the public are entitled or permitted to have access to (with or without payment) including any land which is covered but which is open to the air on at least one side.

# 2. The Requirements

- (1) A person in charge of a dog shall comply with a direction given to him by an authorised officer or agent of the Council or by a police officer to put and keep the dog on a lead of not more than 2.0 metres in length unless
  - (a) that person has a reasonable excuse for failing to do so; or
  - (b) the owner, occupier or other person or authority having control of the land has consented (generally or specifically) to his/her failing to do so.
- (2) For the purposes of this Schedule an authorised person may only give a direction under this Schedule to put and keep a dog on a lead if such restraint is necessary to prevent a nuisance or behaviour by the dog likely to cause annoyance or disturbance to the public on any land to which this Schedule applies and the behaviour would have a detrimental effect on the quality of life of the public.

## 3. Exemptions

The offence does not apply to a person who -

- (a) is registered as a blind person in a register compiled under section 29 of the National Assistance Act 1949; or
- (b) is deaf, in respect of a dog trained by Hearing Dogs for Deaf People (registered charity number 293358) and upon which that person relies for assistance; or
- (c) has a disability which affects his/her mobility, manual dexterity, physical coordination, or ability to lift, carry or otherwise move everyday objects, in respect of a dog trained by a prescribed charity and upon which that person relies for assistance.

# 5. Definition of a lead

For the purposes of this Schedule the definition of a lead is

Any rope, cord, leash, or similar items used to tether control or restrain a dog but does not include any such item which is not actively used as a means of restraint so that the dog remains under a persons close control.

## Number of dogs walked by an individual

## 1. The Restricted Areas

(1) Any land within the Metropolitan Borough of Sefton which is open to the air and to which the public are entitled or permitted to have access to (with or without payment) including any land which is covered but which is open to the air on at least one side.

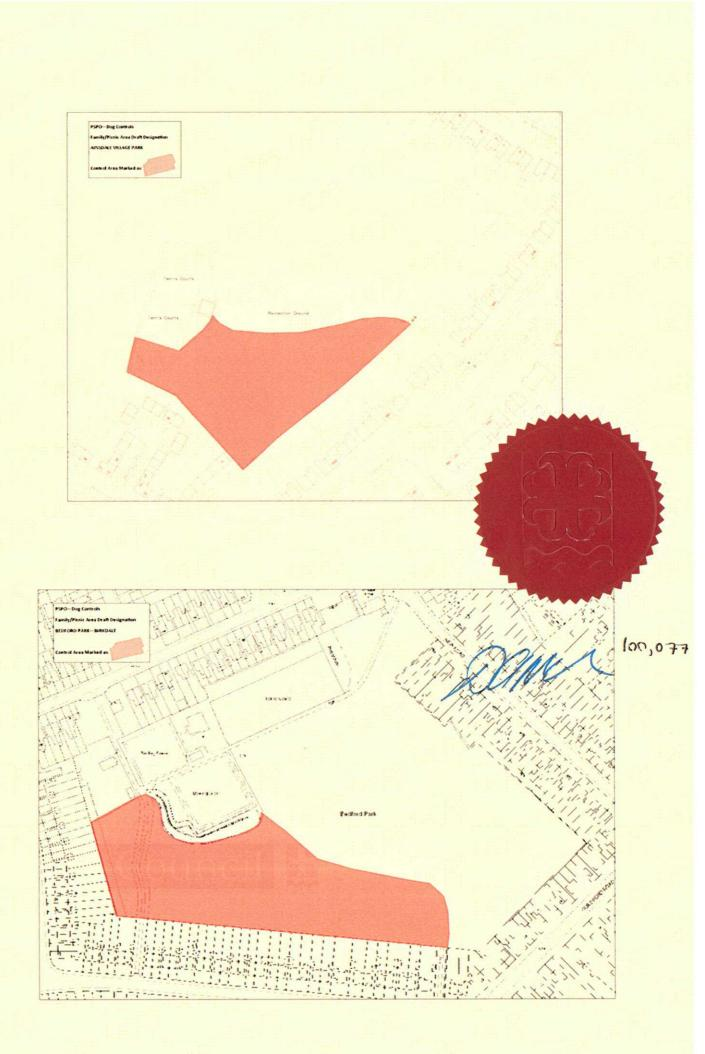
### 2. The Requirements

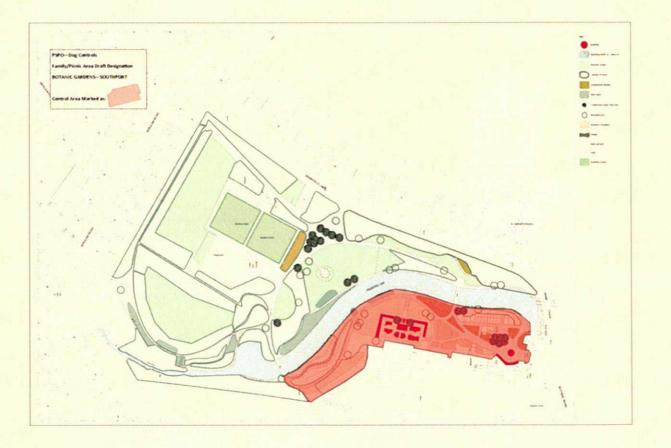
- (1) A person in charge of a dog on land to which this order applies must restrict the number of dogs that can be walked by a single individual to six dogs unless
  - (a) they have reasonable excuse for failing to do so; or
  - (b) the owner, occupier or other person or authority having control of the land has consented (generally or specifically) to his failing to do so.


#### 3. Exemptions

The offence does not apply to a person who -

- (a) is registered as a blind person in a register compiled under section 29 of the National Assistance Act 1949; or
- (b) is deaf, in respect of a dog trained by Hearing Dogs for Deaf People (registered charity number 293358) and upon which that person relies for assistance; or
- (c) has a disability which affects his/her mobility, manual dexterity, physical coordination, or ability to lift, carry or otherwise move everyday objects, in respect of a dog trained by a prescribed charity and upon which that person relies for assistance.



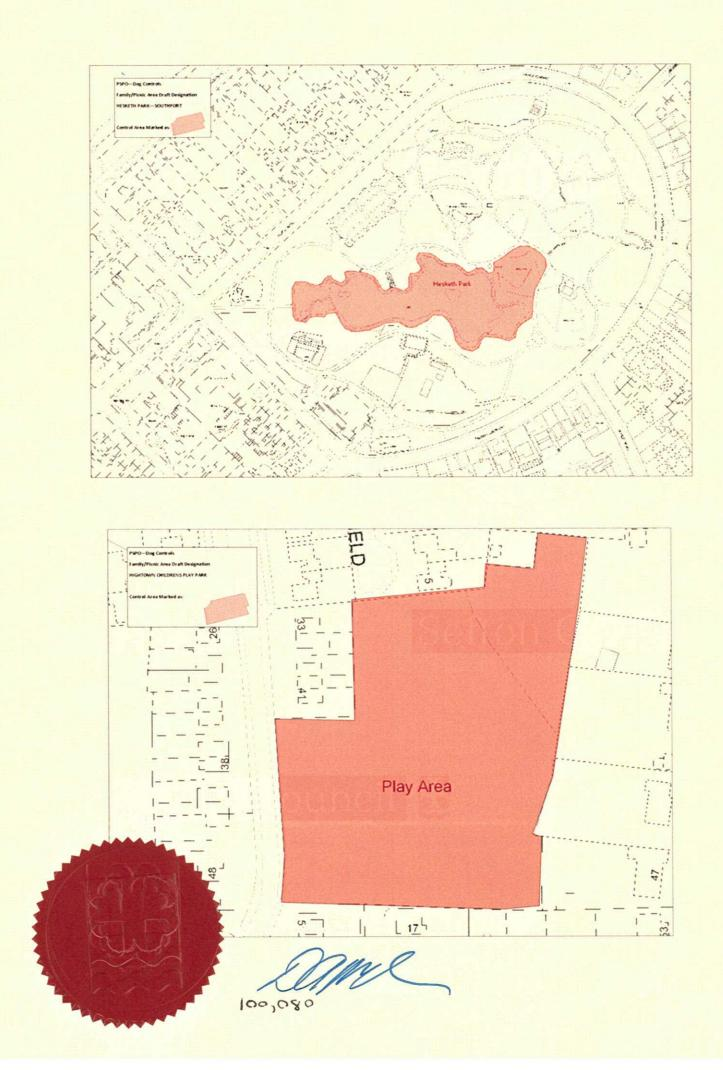


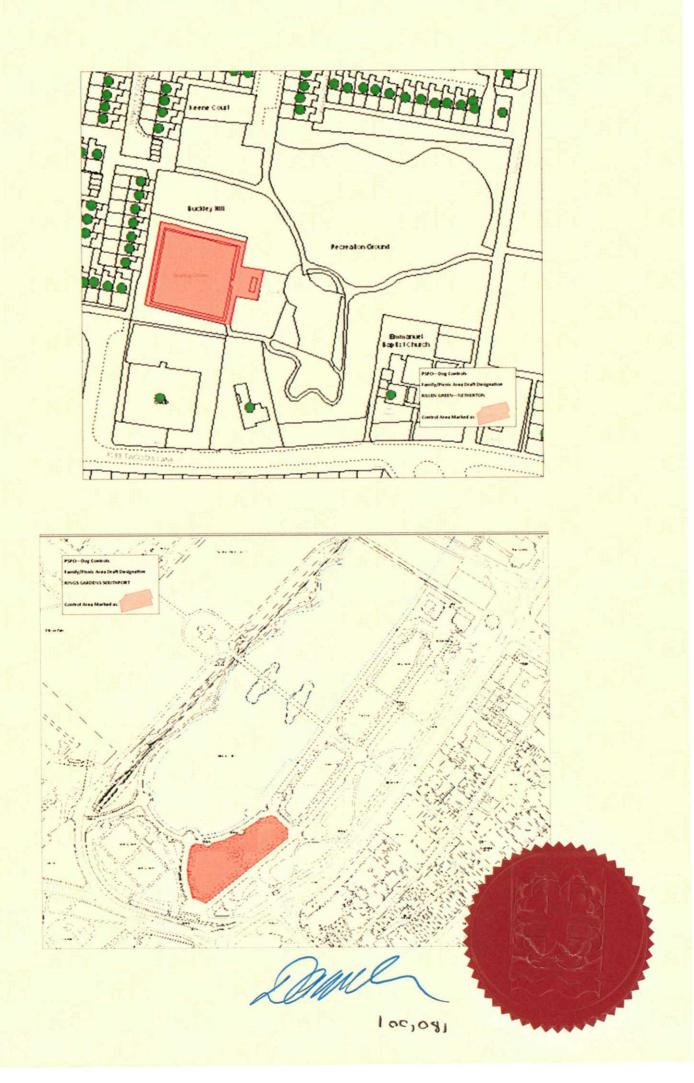



6 1. 14 ..... No. 1 -NULASING 1 . 1 PSPO-Dog Cont 174 Family/Picnic Asea Draft D 1 KE STREET PARK-I CAMO 1 - -- 1 þ 11-- -7 1 T 4r. W 51 1 HATTON HILL PARK-LITHERLAND D 3 SCORESCORES STATE - AFSTERS 0

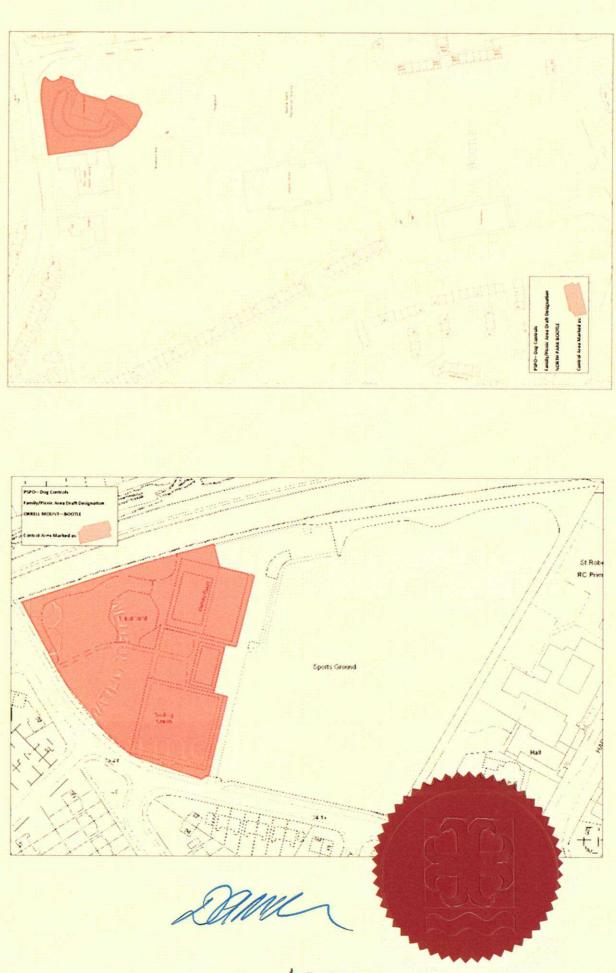
much

100,079

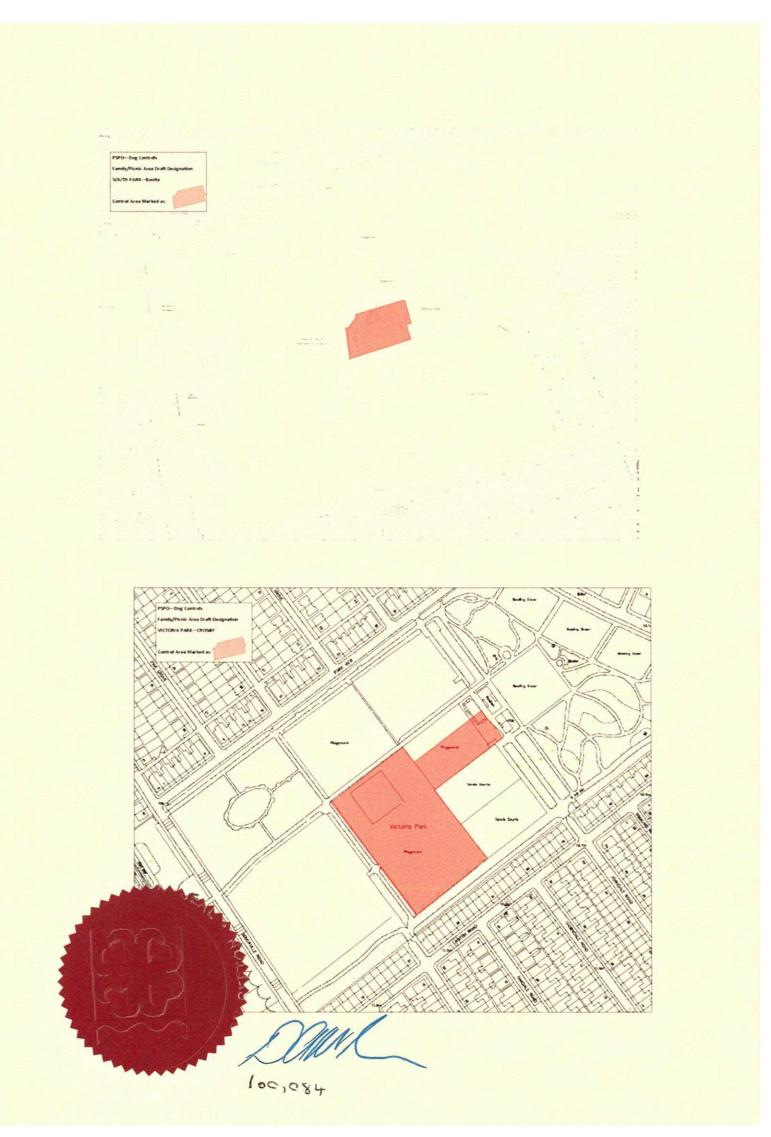









100,083





Sefton Council Proposed Public Spaces Protection Order 2017	
Parks Sites Proposed for Dog Controls	

MARKED SPORTS PITCHES

DEFINITION: 'Perimeter of marked pitch is identified, clearly marked and defined by a sprayed or painted white line'].

DATES ACTIVE: Football and rugby pitches will be marked and in use from 1st September until 31st May every year. Cricket outfields will be marked and in use from April 1st until September 30<sup>th</sup> every year. A list of sites in use will be issued each year to define those sites that will be subject to PSPO controls. When not in use the PSPO controls will not be enforced. Only the area of the marked pitch will be subject to the PSPO controls, and only within the stated dates.

Site	Postcode	Туре	Proposed Dog Controls	Notes
Bedford Park	PR8 4HU	Marked Pitches in Park	Exclusion When Marked	
Bootle Stadium	L20 9PQ	Playing Fields Marked Pitches	Exclusion When Marked	
Brook Vale Playing Fields	L22 3YB	Playing Fields Marked Pitches	Exclusion When Marked	
Buckley Hill Platying Fields	L29 1YB	Playing Fields Marked Pitches	Exclusion When Marked	
Carr Lane Recreation Ground	PR8 3EF	Playing Fields Marked Pitches	Exclusion When Marked	
Chaffers Playing Field	L22 4RN	Playing Fields Marked Pitches	Exclusion When Marked	
Crossens Community Park	PR9 8HT	Marked Football Pitch and Cricket Outfield	Exclusion When Marked	NB the Cricket Square is under the terms of a lease with New victoria Cricket Club
Deansgate Lane	L37 7EP	Marked Pitches in Park	Exclusion When Marked	
Tarleton Road Recreation Ground	PR9 7QW	Playing Fields Marked Pitches	Exclusion When Marked	
Duke Street Park	L37 4AN	Marked Pitches in Park	Exclusion When Marked	
Ferryside Lane Recreation Ground	PR9 9YL	Playing Fields Marked Pitches	Exclusion When Marked	
Litherland Sports Park	L21 7QZ	Playing Fields Marked Pitches	Exclusion When Marked	Site Managed by Leisure Centre (Active Sefton)
Meols Park Recreation Ground	PR8 5HL	Marked Pitches in Park	Exclusion When Marked	
Netherton Activity Centre	L30 3TL	Playing Fields Marked Pitches	Exclusion When Marked	Site Managed by Leisure Centre (Active Sefton)
Orrel Mount Park	L20 6DX	Marked Pitches in Park	Exclusion When Marked	
Portland Street Playing Fields	PR8 6LX	Playing Fields Marked Pitches	Exclusion When Marked	

Russell Road Recreation Ground	PR9 7RF	Leased Playing Fields	According to Legal Status as Leased Site	NB This whole site is currently self-managed by a user group who are seeking a lease agreement for the site - Parks & Greenspaces do not currently manage the site in any way
Sandbrook Road	PR8 3RQ	Playing Fields Marked Pitches	Exclusion When Marked	
Smithy Green	L37 3JZ	Playing Fields Marked Pitches	Exclusion When Marked	
Stuart Road Playing Fields	L20 9EW	School Marked Pitches	Exclusion When Marked	Site Managed by Schools & Family Service
Waterloo Road Recreation Ground	PR8 4QW	Playing Fields Marked Pitches	Exclusion When Marked	Rugby Pitches
BOWLING GREENS		-		
Site	Postcode	Туре	Proposed Dog Control	Notes
Crossens Recreation Ground	PR9 8HT	Bowling Green	NOT APPLICABLE	NB - This site is currently self-managed by a user group who are seeking a lease agreement for the site
Botanic Gardens	PR9 7NB	Bowling Green	Exclusion All Year Round	NB - Bowling greens are not fenced off
Canning Road	PR9 7SP	Bowling Green	NOT APPLICABLE	NB This site is currently self managed by a user group who are seeking a lease agreement for the site
Victoria Park, Southport	PR8 2BZ	Bowling Green	NOT APPLICABLE	NB Leased to Southport Flower Show
Kings Gardens Southport	PR8 1PQ	Bowling Green	Exclusion All Year Round	NB These greens are not fenced-off
Sandbrook Road, Ainsdale	PR8 3RQ	Leased to Club	NOT APPLICABLE	Greens Managed and Leased to Club
Duke Street Park, Formby	L37 4AN	Bowling Green	Exclusion All Year Round	
Moorside Park, Crosby	L23 2RT	Bowling Green	Exclusion All Year Round	
Coronation Park, Crosby	L23 5RD	Bowling Green	Exclusion All Year Round	
Hatton Hill Park, Litherland	L21 9JN	Bowling Green	Exclusion All Year Round	
Derby Park, Bootle	L20 9AA	Bowling Green	Exclusion All Year Round	
Crescent Bowls Moss Lane	L20 0EA	Bowling Green	NOT APPLICABLE	Greens Managed and Leased to Club
Fenced Off Childrens Playgrounds/Ba	all Courts/M	ulti Use Games Areas (MUGAs).	PSPO Control=exclusion of	dogs all year round.
Site	State of	Туре	Proposed Dog Control	Notes
Abbeyfield Park	L30 1PF	Childrens Playground	Exclusion All Year Round	
Ainsdale Village Park	PR8 3BQ	Childrens Playground	Exclusion All Year Round	
Alt Road	L37 6DQ	Childrens Playground	Exclusion All Year Round	

Amos Square	L21 70D	Childrens Playground	Exclusion All Year Round	
Barkfield Lane	L37 3JW	Childrens Playground	Exclusion All Year Round	
Bedford Park	PR8 4HU	Childrens Playground	Exclusion All Year Round	
Botanic Gardens	PR9 7NB	Childrens Playground	Exclusion All Year Round	
Bowersdale Park	L21 3TX	MUGA	Exclusion All Year Round	
Bowersdale Park	L21 3TX	Childrens Playground	Exclusion All Year Round	
Canning Road	PR9 7SP	Childrens Playground	Exclusion All Year Round	
Compton Road	PR8 4HA	Childrens Playground	Exclusion All Year Round	
Copy Farm	L30 7RN	Childrens Playground	Exclusion All Year Round	
Coronation Park	L23 5RD	Playbuilder Facility (Fenced)	Exclusion All Year Round	Within the park's fenced-off childrens' playground
Coronation Park	L23 5RD	Childrens Playground	Exclusion All Year Round	
Coronation Park	L23 5RD	Ball Court (Tennis)	Exclusion All Year Round	
Coronation Park Basket Ball	L23 5RD	Ball Court (Basketball)	Exclusion All Year Round	
Crosby Coastal Park	L22 5SR	Childrens Playground	Exclusion All Year Round	
Crossens Community Park	PR9 8HT	Childrens Playground	Exclusion All Year Round	
Deansgate Lane	L37 7EP	MUGA	Exclusion All Year Round	
Derby Park	L20 9AA	MUGA	Exclusion All Year Round	
Derby Park	L20 9AA	Childrens Playground	Exclusion All Year Round	
Devonshire Road Park	PR9 7BZ	Childrens Playground	Exclusion All Year Round	
Duke Street Park, Formby	L37 4AN	MUGA	Exclusion All Year Round	
Duke Street Park, Formby	L37 4AN	Playbuilder Facility (Fenced)	Exclusion All Year Round	Within the park's fenced-off childrens' playground
Duke Street Park, Formby	L37 4AN	Ball Court (Tennis)	Exclusion All Year Round	
Duke Street Park, Formby	L37 4AN	Childrens Playground	Exclusion All Year Round	
Embryo - Skate Park (North Park)	L20 5BY	Skate Park	Exclusion All Year Round	Whole site is a skate park
Fernbank Drive	L30 7RH	Childrens Playground	Exclusion All Year Round	
Fleetwood Road	PR9 7QN	Childrens Playground	Exclusion All Year Round	
Hapsford Road Park	L21 6NP	Childrens Playground	Exclusion All Year Round	

Hatton Hill Park	L21 9JN	MUGA	Exclusion All Year Round
Hatton Hill Park			
	L21 9JN	Playbuilder Facility (Fenced)	Exclusion All Year Round
Hatton Hill Park	L21 9JN	Childrens Playground	Exclusion All Year Round
Hesketh Park	PR9 9LB	Childrens Playground	Exclusion All Year Round
Hexham Close	L30 1BD	Childrens Playground	Exclusion All Year Round
Hightown Childrens Park	L38 9EX	Childrens Playground	Exclusion All Year Round
Killen Green	L30 OPF	Childrens Playground	Exclusion All Year Round
Kings Gardens, Southport	PR8 1PQ	Childrens Playground	Exclusion All Year Round
Kings Gardens, Southport			
(Toddlers')	PR8 1PQ	Childrens Playground	Exclusion All Year Round
Krater - Skate Park	PR8 1SQ	Skate Park	Exclusion All Year Round
Lonsdale Road	L21 ODS	Childrens Playground	Exclusion All Year Round
Marian Gardens	L30 35W	Childrens Playground	Exclusion All Year Round
Menai Road Park	L20 6PG	Childrens Playground	Exclusion All Year Round
Meols Park Recreation Ground	PR8 5HL	Childrens Playground	Exclusion All Year Round
Moorside Park	L23 2RT	MUGA/Ball Court	Exclusion All Year Round
Moorside Park	L23 2RT	Childrens Playground	Exclusion All Year Round
North Park	L20 5BY	MUGA	Exclusion All Year Round
North Park	L20 5BY	Childrens Playground	Exclusion All Year Round
Old Hall Park	L31 3DY	Childrens Playground	Exclusion All Year Round
Ollery Green	L30 8RU	Childrens Playground	Exclusion All Year Round
Orrell Mount Park	L20 6DX	MUGA	Exclusion All Year Round
Orrell Mount Park	L20 6DX	Childrens Playground	Exclusion All Year Round
Ovington Drive	PR8 6JW	Childrens Playground	Exclusion All Year Round
Pinfold Lane	PR8 3QH	Childrens Playground	Exclusion All Year Round
Poets Park (Toddler)	L20 4SE	Childrens Playground	Exclusion All Year Round
Poets Park	L20 4SE	Childrens Playground	Exclusion All Year Round
Poets Park	L20 4SE	MUGA	Exclusion All Year Round

Potters Barn Park	L22 1RO	MUGA/Ball Court	Exclusion All Year Round	
Potters Barn Park	L22 1RO	Skate Park	Exclusion All Year Round	Within Park
Rainbow Drive Park	L31 1BW	Childrens Playground	Exclusion All Year Round	
Runnells Lane	L23 1UH	MUGA	Exclusion All Year Round	
Sandbrook Road	PR8 3RQ	MUGA	Exclusion All Year Round	
Sandbrook Road	PR8 3RQ	Childrens Playground	Exclusion All Year Round	
Smithy Green	L37 3JZ	Childrens Playground	Exclusion All Year Round	
South Park	L20 7DA	MUGA	Exclusion All Year Round	
South Park	L20 7DA	Childrens Playground	Exclusion All Year Round	
South Park (Toddler)	L20 7DA	Childrens Playground	Exclusion All Year Round	
Town Lane	PR8 6NJ	Childrens Playground	Exclusion All Year Round	
Victoria Park, Crosby	L22 2AP	MUGA/Ball Court	Exclusion All Year Round	
Victoria Park, Crosby	L22 2AP	Childrens Playground	Exclusion All Year Round	
Victoria Park, Crosby	L22 2AP	Childrens Playground (Toddlers)	Exclusion All Year Round	
Victoria Park, Crosby	L22 2AP	Tennis Courts	Exclusion All Year Round	
Victoria Park Tennis Courts T & A	PR8 2BZ	Ball Court (Tennis)	NOT APPLICABLE	
Picnic/Family Areas				
Picnic/Family Areas within the sites	listed below	as defined on the maps for the	sites.	
Demarcation of zones on sites will b	e done by a v	variety of means to suit the site	A mixture of maps, signs, s	tickers, stencils and colour coded posts will be used.
Site		Control Type	Proposed Dog Control	Notes
Ainsdale Village Park	PR8 3BQ	Family/Picnic Area	Dogs on Leads	Control zone is at south/west end of site, and contains fenced childrens playground.
Bedford Park	PR8 4HU	Family/Picnic Area	Dogs on Leads	Control zone contains an open play area and is bounded by footpaths and fenced playground.
Botanic Gardens	PR9 7NB	Family/Picnic Area	Dogs on Leads	Control zone contains aviary, cafe/museum exterior, forma flowers beds and school entrance.
Bowersdale Park	L21 3TX	Family/Picnic Area	Dogs on Leads	Control zone adjacent to cafe and childrens playground.

Duke Street Park				Control zone contains and is adjacent to childrens
	L37 4AN	Family/Picnic Area	Dogs on Leads	playground and tennis courts.
Hatton Hill Park	L21 9JN	Family/Picnic Area	Dogs on Leads	Control zone contains childrens playground, and is bounded by park pavilion and bowling greens.
Hesketh Park	PR9 9LB	Family/Picnic Area	Dogs on Leads	Control zone forms narrow lakeside path and the bands lawn between tge cafe/childrens playground and the lake.
Hightown Childrens Park	L38 9EX	Family/Picnic Area	Dogs on Leads	Whole site is control zone based on nearby dunes and beach being used more for dogs.
Kings Gardens, Southport	PR8 1PQ	Family/Picnic Area	Dogs on Leads	Control zone is The Community Garden. Requested by participants in Kings Gardens public consultation.
Killen Green	L30 OPF	Family/Picnic Area	Dogs on Leads	Control zone is contained within the disused fenced bowling green.
Marian Gardens	L30 35W	Family/Picnic Area	Dogs on Leads	Control zone is defined within a triangle of footpaths and contains childrens playground.
Moorside Park	L23 2RT	Family/Picnic Area	Dogs on Leads	Control zone is the rose garden area with lawns and seating. contained within one corner of park.
North Park	L20 5BY	Family/Picnic Area	Dogs on Leads	Control zone is in north east corner of park and is defined by low kick-rail fence and contains fenced ball court.
Orrell Mount Park	L20 6DX	Family/Picnic Area	Dogs on Leads	Control zone is at north end of park and encompasses childrens playground and grassed areas.
South Park	L20 7DA	Family/Picnic Area	Dogs on Leads	Control zone is around park hub building with picnic benches.
Victoria Park, Crosby	L22 2AP	Family/Picnic Area	Dogs on Leads	Control zone is in central zone of park - adjacent to fenced and open childrens playgrounds, adjacent to ball courts.